



REGIONAL SPECIALISED METEOROLOGICAL CENTRE-TROPICAL CYCLONES, NEW DELHI TROPICAL CYCLONE ADVISORY BULLETIN NO. 6

FROM: RSMC -TROPICAL CYCLONES, NEW DELHI

TO: STORM WARNING CENTRE, NAYPYI TAW (MYANMAR) STORM WARNING CENTRE, BANGKOK (THAILAND) STORM WARNING CENTRE, COLOMBO (SRILANKA) STORM WARNING CENTRE, DHAKA (BANGLADESH) STORM WARNING CENTRE, KARACHI (PAKISTAN) METEOROLOGICAL OFFICE, MALE (MALDIVES) OMAN METEOROLOGICAL DEPARTMENT, MUSCAT (THROUGH RTH JEDDAH) YEMEN METEOROLOGICAL SERVICES, REPUBLIC OF YEMEN (THROUGH RTH JEDDAH) NATIONAL CENTRE FOR METEOROLOGY, UAE (THROUGH RTH JEDDAH) PRESIDENCY OF METEOROLOGY AND ENVIRONMENT, SAUDI ARABIA (THROUGH RTH JEDDAH) IRAN METEOROLOGICAL ORGANISATION, (THROUGH RTH JEDDAH) QATAR METEOROLOGICAL DEPARTMENT (THROUGH RTH JEDDAH)

TROPICAL CYCLONE ADVISORY NO. 6 FOR NORTH INDIAN OCEAN (THE BAY OF BENGAL AND ARABIAN SEA) VALID FOR NEXT 120 HOURS ISSUED AT 1630 UTC OF 24.05.2021 BASED ON 1500 UTC OF 24.05.2021.

Sub: CYCLONIC STORM "YAAS" (PRONOUNCED AS "YASS") OVER EASTCENTRAL BAY OF BENGAL

THE **CYCLONIC STORM 'YAAS' (PRONOUNCED AS 'YASS')** OVER EASTCENTRAL BAY OF BENGAL MOVED NORTH-NORTHWESTWARDS WITH A SPEED OF ABOUT 12 KMPH DURING PAST 06 HOURS, AND LAY CENTRED AT 1500 UTC OF TODAY, THE 24TH MAY, 2021 OVER EASTCENTRAL BAY OF BENGAL NEAR LATITUDE 17.4°N AND LONGITUDE 89.2°E, ABOUT 420 KM SOUTH-SOUTHEAST OF PARADIP (42976), 510 KM SOUTH-SOUTHEAST OF BALASORE (42895), 500 KM SOUTH-SOUTHEAST OF DIGHA (42901) AND 520KM NEARLY SOUTH OF KHEPUPARA (41984).

IT IS VERY LIKELY TO MOVE NORTH-NORTHWESTWARDS, INTENSIFY FURTHER INTO A **SEVERE CYCLONIC STORM** DURING NEXT 06 HOURS AND INTO A **VERY SEVERE CYCLONIC STORM** DURING SUBSEQUENT 12 HOURS. IT WOULD CONTINUE TO MOVE NORTH-NORTHWESTWARDS, INTENSIFY FURTHER AND REACH NORTHWEST BAY OF BENGAL NEAR NORTH ODISHA AND WEST BENGAL COASTS BY 26TH MAY EARLY MORNING (2100 UTC OF 25TH -0000 UTC OF 26TH). IT IS VERY LIKELY TO CROSS NORTH ODISHA-WEST BENGAL COASTS BETWEEN PARADIP (42976) AND SAGAR ISLANDS (42903) AROUND BALASORE (42895) DURING NOON (DURING 0500-0700 UTC) OF 26TH MAY AS A VERY SEVERE CYCLONIC STORM.

FORECAST TRACK AND INTENSITY ARE GIVEN IN THE FOLLOWING TABLE:

DATE/TIME(UTC)	POSITION LAT. ⁰ N/ LONG. ⁰ E	MAXIMUM SUSTAINED SURFACE	CATEGORY OF CYCLONIC DISTURBANCE
		WIND SPEED (KMPH)	
24.05.21/1500	17.4/89.2	80-90 GUSTING TO 100	CYCLONIC STORM
24.05.21/1800	17.6/89.0	90-100 GUSTING TO 110	SEVERE CYCLONIC STORM
25.05.21/0000	18.2/88.7	100-110 GUSTING TO 120	SEVERE CYCLONIC STORM
25.05.21/0600	18.9/88.3	120-130 GUSTING TO 145	VERY SEVERE CYCLONIC
			STORM

25.05.21/1200	19.7/87.9	135-145 GUSTING TO 160	VERY SEVERE CYCLONIC STORM
26.05.21/0000	20.9/87.3	155-165 GUSTING TO 185	VERY SEVERE CYCLONIC STORM
26.05.21/1200	21.9/86.7	125-135 GUSTING TO 150	VERY SEVERE CYCLONIC STORM
27.05.21/0000	22.5/86.3	70-80 GUSTING TO 90	CYCLONIC STORM
27.05.21/1200	23.2/85.6	40-50 GUSTING TO 60	DEPRESSION

THE MAXIMUM SUSTAINED WIND SPEED IS 40 KNOTS GUSTING TO 50 KNOTS AROUND SYSTEM CENTRE. SEA CONDITION IS ROUGH TO VERY ROUGH. THE ESTIMATED CENTRAL PRESSURE IS 988 HPA.

AT 1200 UTC, A BUOY (23093) NEAR 16.3N/88.0E REPORTED MAXIMUM SUSTAINED WIND OF 280°/25 KTS AND MEAN SEA LEVEL PRESSURE OF 988.2 HPA. ANOTHER BUOY (23092) NEAR 17.5N/89.1E REPORTED MAXIMUM SUSTAINED WIND OF 050°/20 KTS AND MEAN SEA LEVEL PRESSURE OF 985 HPA.

AS PER SATELLITE IMAGERY BASED ON 1500 UTC OF TODAY, THE 24TH MAY, THE CLOUDS ARE ORGANISED IN SHEAR PATTERN. INTENSITY OF THE SYSTEM IS CHARACTERISED AS T 3.0. BROKEN LOW AND MEDIUM CLOUDS WITH EMBEDDED INTENSE TO VERY INTENSE CONVECTION LAY OVER THE AREA BETWEEN LATITUDE 14.0°N & 21°N AND 84.0°E & 90.0E . MINIMUM CLOUD TOP TEMPERATURE IS 93°C.

REMARKS:

THE MADDEN JULIAN OSCILLATION (MJO) INDEX CURRENTLY LIES IN PHASE 5 WITH AMPLITUDE NEAR 1. THEREAFTER, IT WILL MOVE ACROSS PHASES 6-8 WITH AMPLITUDE LESS THAN 1. MJO IS CONDUCIVE FOR ENHANCEMENT OF CONVECTION OVER THE BAY OF BENGAL (BOB) TODAY. THE TROPICAL CYCLONE HEAT POTENTIAL (TCHP) IS ABOUT 150 KJ/CM² OVER MAJOR PARTS OF BOB. IT IS SLIGHTLY DECREASING OVER EXTREME NORTH BOB AND ALONG & OFF ANDHRA, ODISHA, WEST BENGAL COASTS. SEA SURFACE TEMPERATURE (SST) IS AROUND 30-31°C OVER MAJOR PARTS OF BOB.

THE UPPER TROPOSPHERIC RIDGE RUNS ALONG 21.5^oN. POSITIVE LOW LEVEL VORTICITY HAS INCREASED AND NOW IT IS OF 250-300 X10⁻⁶ S⁻¹ AROUND SYSTEM CENTRE WITH VERTICAL EXTENSION UPTO 200 HPA LEVEL. LOW LEVEL CONVERGENCE NOW IS (ABOUT 50 X 10⁻⁵ S⁻¹) TO THE SOUTHWEST OF SYSTEM CENTRE. THE POSITIVE UPPER LEVEL DIVERGENCE IS 30x 10⁻⁵ S⁻¹ AND LAY TO THE SOUTHWEST OF SYSTEM CENTRE. THE POSITIVE CENTRE. MODERATE VERTICAL WIND SHEAR (VWS) (20-25 KTS) IS PREVAILING OVER THE SYSYEM CENTRE. THE SEA CONDITIONS AND EXISTING ENVIRONMENTAL FEATURES LIKE ENHANCED LOW LEVEL VORTICITY, LOWER LEVEL CONVERGENCE, ENHANCED EQUATORWARD & POLEWARD OUTFLOW ARE CONDUCIVE FOR FURTHER INTENSIFICATION OF THE SYSTEM INTO A SEVERE CYCLONIC STORM DURING NEXT 12 HOURS.

MOST OF THE NUMERICAL MODELS INCLUDING IMD GFS, NCEP GFS, ECMWF AND NCUM ARE UNANIMOUSLY INDICATING NORTH-NORTHWESTWARD MOVEMENT TOWARDS NORTH ODISHA AND WEST BENGAL COASTS. MODELS ARE ALSO INDICATING RAPID INTENSIFICATION OF SYSTEM UPTO VERY SEVERE CYCLONIC STORM CATEGORY. BUT THERE IS LARGE DIVERGENCE AMONG VARIOUS MODELS WITH RESPECT TO THE TIME OF LANDFALL. HOWEVER, CONSIDERING THE MEAN MODEL GUIDANCE, THE SYSTEM IS EXPECTED TO REACH NORTH BAY OF BENGAL NEAR WEST BENGAL AND ADJOINING NORTH ODISHA & BANGLADESH COASTS ON 26TH MAY EARLY MORNING (2100 UTC OF 25TH -0000 UTC OF 26TH).

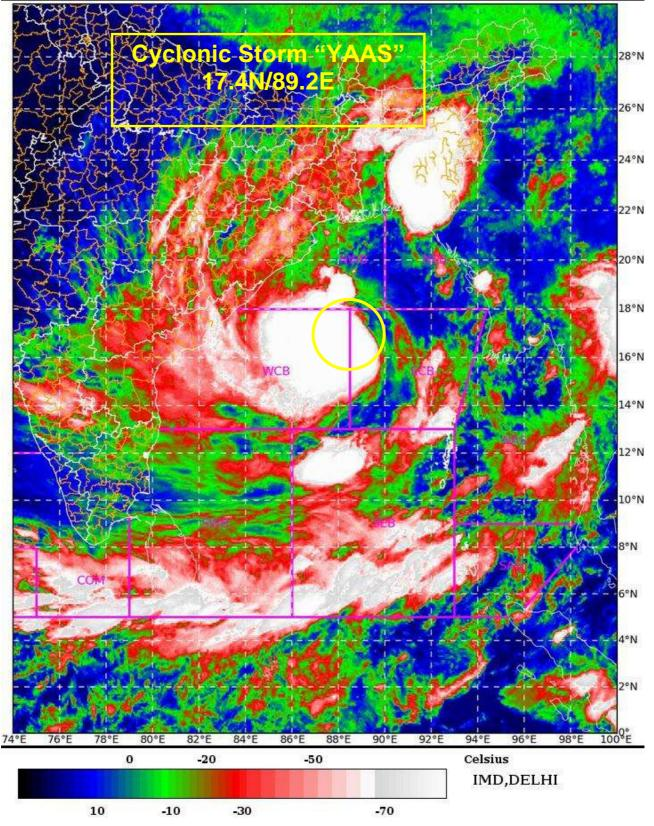
IT IS VERY LIKELY TO CROSS NORTH ODISHA AND ADJOINING WEST BENGAL COASTS AROUND NOON (AROUND 0500-0700 UTC) OF 26TH MAY.

IN VIEW OF ABOVE, IT IS INFERED THAT THE CYCLONIC STORM "YAAS" IS VERY LIKELY TO MOVE NORTH-NORTHWESTWARDS AND INTENSIFY INTO A **SEVERE CYCLONIC STORM** DURING NEXT 12 HOURS AND FURTHER INTO A VERY SEVERE CYCLONIC STORM DURING SUBSEQUENT 12 HOURS. IT WOULD CONTINUE TO MOVE NORTH-NORTHWESTWARDS AND REACH NORTHWEST BAY OF BENGAL NEAR NORTH ODISHA AND WEST BENGAL COASTS BY 26TH MAY EARLY MORNING (2100 UTC OF 25TH-0000 UTC OF 26TH). IT IS VERY LIKELY TO CROSS NORTH ODISHA - WEST BENGAL BETWEEN PARADIP (42976) AND SAGAR ISLANDS (42903) BY NOON (0500-0700 UTC) OF 26TH MAY AS A VERY SEVERE CYCLONIC STORM.

> (D R PATTANAIK) SCIENTIST-F, RSMC NEWDELHI

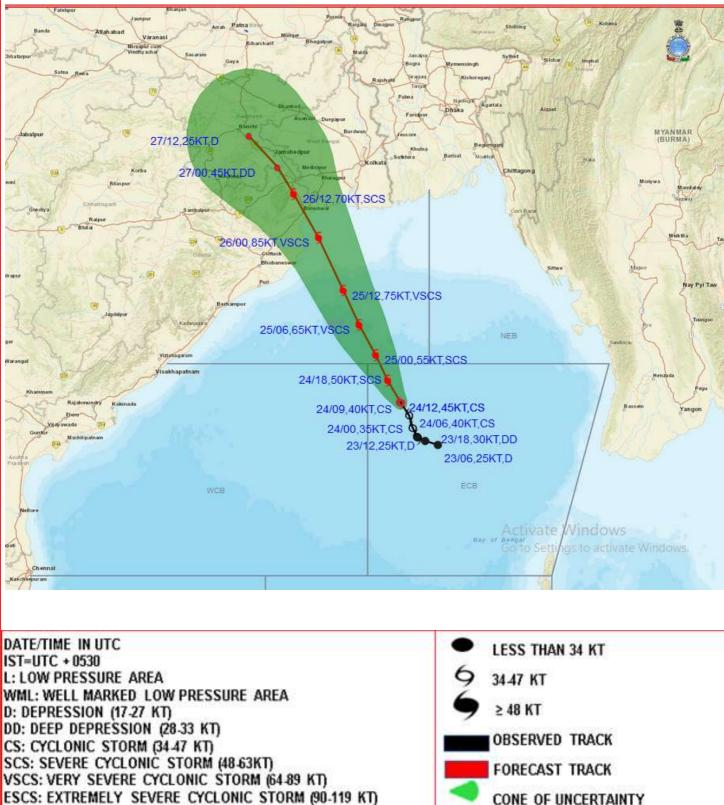
SAT : INSAT-3D IMG IMG_TIR1_TEMP 10.8 um L1C Mercator 24-05-2021/(1500 to 1526) GMT 24-05-2021/(2030 to 2056) IST





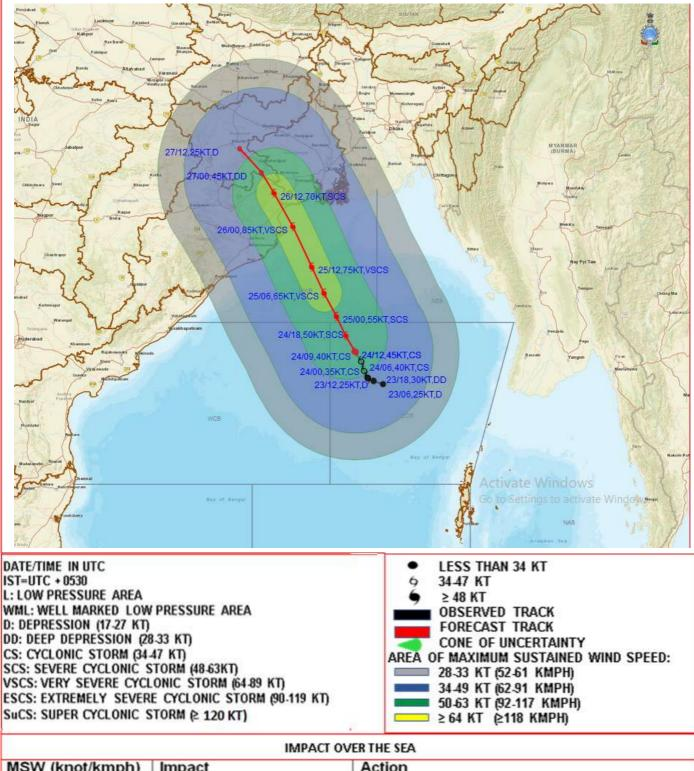


OBSERVED AND FORECAST TRACK ALONGWITH CONE OF UNCERTAINITY OF CYCLONIC STORM "YAAS" **OVER** EASTCENTRAL BAY OF BENGAL BASED ON 1200 UTC OF 24th MAY, 2021



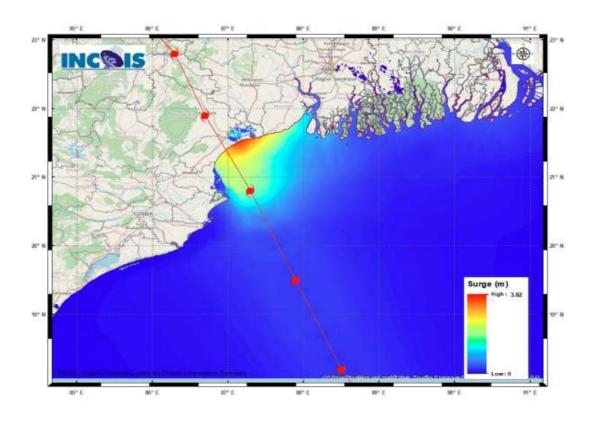
SuCS: SUPER CYCLONIC STORM (2 120 KT)

OBSERVED AND FORECAST TRACK ALONGWITH QUADRANT WIND DISTRIBUTION OF CYCLONIC STORM "YAAS" OVER EASTCENTRAL BAY OF BENGAL BASED ON 1200 UTC OF 24th MAY, 2021



MSW (knot/kmph)	Impact	Action
28-33 (52-61)	Very rough seas	Total suspension of fishing operations
34-49 (62-91)	High to very high seas	Total suspension of fishing operations
50-63 (92-117)	Very high seas	Total suspension of fishing operations
≥ 64 (≥118)	Phenomenal	Total suspension of fishing operations

Storm Surge Forecast around the time of Landfall:



STORM SURGE HEIGHT INFORMATION:

* The below listed surge heights are over and above astronomical tide.

MANDAL/TALUK	DISTRICT	STATE / UNION TERRITORY	NEAREST PLACE OF HABITATION	STORM SURGE (m) *	EXPECTED INUNDATION EXTENT (km)
Baleshwar	Baleshwar	Odisha	Kumbhirgari	2.1-3.8	Upto 2.33
Basirhat	North 24 Parganas	West Bengal	Amlamethi	0.5-0.9	Upto 0.37
Bhadrak	Bhadrak	Odisha	Mohanpur	0.9-2.1	Upto 7.02
Diamond Harbour	South 24 Parganas	West Bengal	Pashchim Bhabanipur	0.5-1.1	Upto 0.78
Kanthi	Purba Medinipur	West Bengal	Safar Chata	0.5-2.9	Upto 1.50
Kendraparha	Kendrapara	Odisha	Tikayat Nagar	0.5-1.5	Upto 2.64
Tamluk	Purba Medinipur	West Bengal	Jamitta	0.5-1.3	Upto 0.42
Uluberiya	Haora	West Bengal	Orphuli	0.5-0.8	Upto 0.44